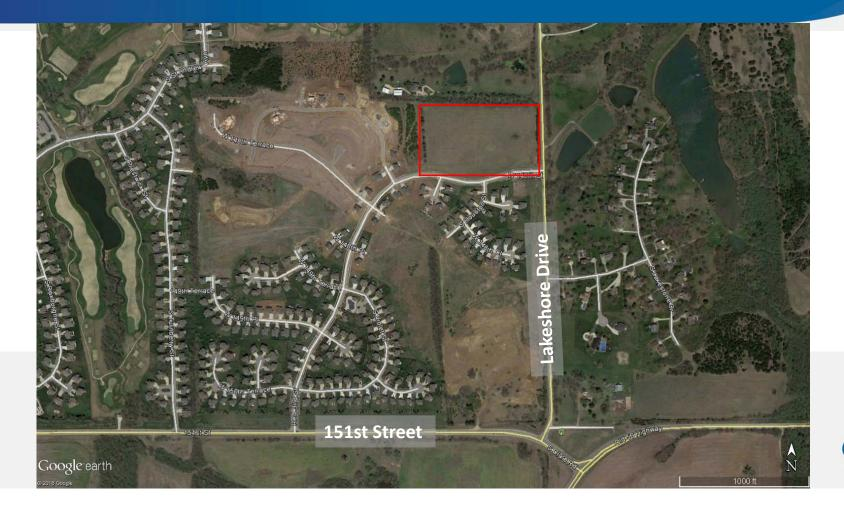
Attachment A

Fire Station No. 8

Beth Wright, Deputy Director/City Engineer Public Works Ellen Foster, AIA, Finkle Williams Architects January 7, 2020



LOCATION MAP AERIAL











EXISTING SITE PHOTOS





CIVIL PLAN





AERIAL PERSPECTIVE





VIEW FROM LAKESHORE (GOING NORTH)



VIEW FROM EAST (LAKESHORE DR.)





VIEW FROM LAKESHORE (GOING NORTH)





VIEW FROM HOUSTON ST. (SOUTH NEIGHBORHOOD)




VIEW FROM WEST (FIREFIGHTER ENTRY)






VIEW INSIDE APARATUS BAY



BUILDING MATERIALS







STACKED LIMESTONE

FIBER-CEMENT SIDING

STANDING SEAM METAL ROOF



DARK ALUMINUM FRAMES CAST STONE WINDOW SILLS



SCHEMATIC LANDSCAPE PLAN





PRELIMINARY LANDSCAPE IMAGERY



SHORTGRASS PRAIRIE SPRING/SUMMER



SEDGE MEADOW / RAIN GARDEN



SEDGE MEADOW / RAIN GARDEN





MILESTONE SCHEDULE

	2019									T	2020											2021																
	J	F	М	Α	Μ	J	J	Α	9	5 (0	Ν	D		J	F	М	Α	М	J	J	Α	S	0	Ν	D	J	F	М	Α	Μ	J	J	Α	S	0	Ν	
Fire Station #8	DESIGN												PLANNING		ЛІТ											••••••												
													1	DESIGN/PERM				1	1										1			Î	1					
						1											Ĩ			GMF	•	1	1			•	•	1	•				•		.		.	1
														CONSTRUCTION												1												

- Neighborhood Meeting
- Planning Commission
- Council Approval
- GMP
- Construction Start
- Substantial Completion

February 2020 March 2020 April 2020 June/July 2020 Summer 2020 Early Summer 2021



QUESTIONS?





